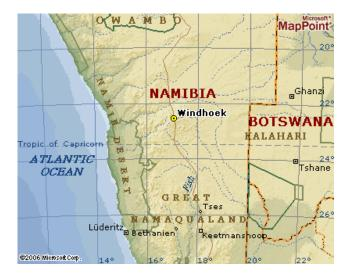
Africa 2007







# First Stop Namíbía



Ongava Lodge, southern boundary of Etosha Nat. Park, Northen Namibia,



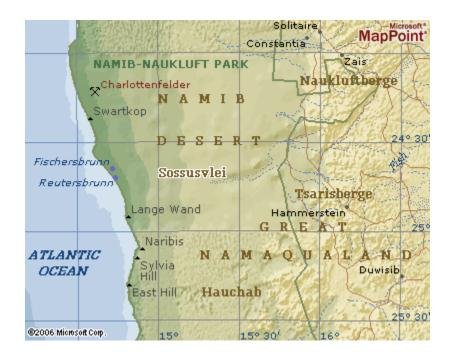


is situated along the southern boundary of Etosha National Park in the privately owned Ongava Game Reserve. Ongava is the ideal place from which to base your activities when visiting Etosha. Accommodation comprises twelve air-conditioned brick, rock and thatch chalets, each with en-suite facilities.

Meals are either served in the main dining area under thatch with a view over the camp's water hole, or on the dining deck under the stars. Activities include game drives in open 4x4 vehicles into the Okaukuejo area of Etosha where Lion, Elephant, Cheetah, Gemsbok, Springbok and

Hartebeest can be seen at many of the waterholes in the park.

In addition, night drives, hides and walks with armed guides are enjoyed on the private reserve. Ongava has resident White and Black Rhino, giving guests staying at Ongava the unique opportunity to see both of these charismatic species.



### SOSSUSVLEI MOUNTAIN LODGE Namib Desert Namibia

- Namib the world's oldest desert
- Highest sand dunes
- Desert-adapted wildlife like rare oryx antelope
- Fascinating NamibRand Nature Reserve
- Exclusive traversing rights over 13 000 hectares (32 123 acres)
- Thrilling desert activities include quadbiking
- Malaria-free wilderness
- Private Observatory
- Stargazing with professional astronomers




#### ENQUIRE NOW

#### ABOUT THE LODGE SOSSUSVLEI MOUNTAIN LODGE, NAMIBIA

Experience the haunting beauty of the Namib Desert at Sossusvlei Mountain Lodge, situated in the foothills of the private NamibRand Nature Reserve in Namibia. Thanks to conservation efforts, the NamibRand spans 180 000 hectares (445 000 acres) of pristine desert wilderness, and is the largest private nature reserve in Southern Africa.

The Namib – known as 'The Living Desert' – is a world of vast space, endless horizons, dramatic desertscapes and jagged mountain heights. Led by Sossusvlei's expert rangers and naturalists, explore the desert by quadbikes (all-terrain four-wheeled motorcycles), open 4x4 vehicles – even by hot-air balloon. Excursions to the famous Sossusvlei sand dunes, the highest in the world, and Sesriem Canyon will add to this unforgettable desert-safari experience.



#### ACCOMMODATION SOSSUSVLEI DESERT VILLAS, NAMIBIA



**Cool Namib Desert accommodation:** Cradled against the ancient mountains, this exclusive safari lodge offers a sophisticated desert experience. Comprising just 10 air-conditioned stone and glass desert villas, swimming pool, gracious guest areas and viewing deck, the Lodge affords absolute privacy in spectacular desert surrounds Read more...

Sossusvlei Mountain Lodge (Namibia) was voted onto the ,i>US Conde Nast Traveler's "Hot List" 2001.

## Onto South Africa







Dulini Private Game Lodge Sabi Sand Experience the warm embrace of Africa

"....An adventure to be lived...."

Embraced in a leafy canopy of Ebony Trees, 6 traditionally thatched suites of the Dulini **Private Game Lodge Sabi Sand** grace the banks of the Mabrak River. The personal indulgence of each guest in the romance of the African Safari is our wish. As one of only 12 guests, it is our privilege to fulfil your every romantic dream.

Each suite in our luxury game lodge is individual in character ranging from the old world charm of the



Classic Safari Suites; a marriage of African and colonial elegance in the African Heritage Suites; and ethnic tranquility in the African Contemporary Suites. The subtle blend of pan-African art and the traditional safari theme, achieves an enchantingly eclectic style epitomizing the African Renaissance.

For more, larger images of Dulini **Private Game Lodge Sabi Sand** - <u>click here</u>

#### "....The Camp at a Glance ...."

#### Dulini Private Game Reserve

- Capacity 12 guests
- 6 Luxurious suites with bathrooms, indoor and outdoor showers, private decks and private pools per suite
- Totally refurbished in 2003
- Full range of guest amenities such as shampoo, bath oil, body lotions, etc
- Insect proof screening on all windows and sliding doors
- *Hair dryers*
- Bath robes
- Insect repellent supplied in all bedrooms and on all vehicles
- The maximum number of guests per vehicle is 6
- Up-to-date magazines in all bedrooms
- Purified water
- Filtered swimming pool
- Open air boma where dinner is enjoyed under the stars
- International direct dial telephones in each bedroom 24 hours
- Facsimile
- 24 hour electricity
- 24-hour air-conditioning and heating
- Room service
- Separate tour guides accommodation
- Safari bar including an international selection of beverages
- Safari boutique
- Safety deposit facilities
- Bush gymnasium

# And Finally, Zambia

## PUKU RIDGE South luangwa national park



For millennia, this low, rocky ridge has overlooked the wide, water-rich valley. From this vantage point among the trees, predators and hunters would quietly observe the prolific hunting grounds spread out below.

But now visitors come to Puku Ridge to revel in the abundance of wildlife and the comforts of a traditional old-world safari camp.

Named for the elusive Puku antelope which never strays far from water, this beautiful camp among the trees overlooks a sweeping expanse of the fertile Kakumbi dambo (valley). Here, the living is easy for both visitors and wildlife.

Puku Ridge Tented Camp is small and intimate, built unobtrusively close to the wild. Each of the six comfortably furnished safari tents has its own lavish bathroom

which provides the option of taking a shower with the sun on your shoulders.

The diverse wildlife along the dambo offers great opportunities for photography, whether you choose to explore on foot with a keen-eyed guide, or range further afield in a safari vehicle. And in the evenings, you dine with the night sounds of Africa for a soundtrack.

#### Puku Ridge inhabits a remote world of its own, watching the ancient patterns of life and survival while treating its visitors to enjoyably civilised hospitality.

#### SITUATION /LOCATION

12 bed tented safari camp in a remote wildlife area in South Luangwa National Park. Puku Ridge is located in a very high game rich wild life area.

#### ACCOMMODATION

6 Spacious walk-in canvas safari tents with a wrap around view of the flood plains below. Each tent contains private bathroom facilities. Well-lit pathways cleared of undergrowth connect the tents to the main bar/lounge. The natural vegetation has been left as undisturbed as possible.

#### ALL UNITS HAVE

- · Toilet, basin, indoor and outdoor showers and sunken bath
- · Two three-quarter beds, double or king size beds
- Mosquito nets
- Private verandah
- Ceiling fans
- Hair dryers

#### MEAL TIMES

Meal times are at the usually accepted times but can be dependent on safari activities. A wide range of cuisine is served blending local ingredients with international flavours. Meals will be served outdoors whenever possible.

#### AMENITIES AND SERVICES

- Laundry
- Evening camp fire
- Charter flights available
- 2 game activities per day. The emphasis in this area is the wonderful opportunities for walking safaris.

#### CHILDREN'S POLICY

Due to the proximity to wild and dangerous animals, only children aged 12 years and above are accepted at this camp

#### RATES INCLUDE

- 3 meals a day
- Return ground airport transfers to and from Mfuwe International Airport
- 2 game viewing activities per day including game drives, walking safaris and night drives
- Park Entry fees
- Soft drinks, local beers, house wines
- Laundry service
- Service Charge

#### **RATES EXCLUDE**

- · Visas which may be required
- · Imported wine and spirits

#### ACTIVITIES

• Full range of game drives and night drives - in South Luangwa National Park using open four-wheel-drive vehicles driven by a knowledgeable guide.

- · Game to be seen includes Elephant, Lion, Leopard, Wild Dog, Buffalo and Giraffe.
- · Guided Walks by a professional guide and an armed national parks scout.

Puku Ridge Tented Camp: RATES

## Sussi Lodge, Victoria Falls, in southern Zambia



Above: Fill up your senses with a night in the forest canopy: luxuriate in your beautiful treehouse overlooking the broad Zambezi River, just upstream of the Falls themselves.

Sussi Lodge & <u>Chuma House</u> are named after David Livingstone's faithful friends and consists of an exclusive, upmarket lodge and a spacious two bedroom villa. Both of which take full advantage of their enchanting riverbank setting.

Conference Facilities available at Sussi Lodge Click here for more information.


We have a fantastic wedding package available for guests staying at Sussi Lodge. Click here for more information.

**Guest accommodation** consists of 10 luxury tree-houses, built into the living canopy of giant ebony trees lining the bank. Each unit has a private view of the Zambezi from its own deck among the branches. The main lodge building features a spectacular raised bar/lounge deck, open air dining area, swimming pool and lawns sweeping down to the water's edge.

**Resident wildlife, such** as hippopotamus and elephant, is likely to wander through the Lodge grounds at any time, since in the National Park they have priority. A wide choice of activities adds to the attractions of this elegant, secluded retreat.







#### ALL INCLUSIVE ACTIVITIES INCLUDE

 A guided tour of Victoria Falls and rain forest on the Zambian Side

• Game drive in the Mosi-oa-Tunya National Park where Zambia's only white rhino can be spotted

• A Cultural tour of Livingstone including a visit to the Museum and The Maramba Village

- Nature walks in the surrounding area
- A shopping Tour in Livingstone Town
- · Early morning or sunset river cruise on our
- 12 seater boat
- · Fishing in the Zambezi River

### Additional activities that can be booked at an extra cost include:

- · White water rafting
- Canoeing
- Sunset cruises
- Helicopter and microlight adventures
- Horseback safaris
- Elephant Back safaris
- Bungi Jumping
- and so much more!

#### AMENITIES AND SERVICES

- Safari Spa
- Swimming pool
- Curio shop
- Conference facilities
- Laundry
- Evening camp fire
- Road transfers are available from Victoria Falls town & airport, and from Livingstone town & airport.

#### ALL TREEHOUSES HAVE

- · En-suite toilet, basin, shower & bath
- Private viewing deck
- Mini bar
- Mosquito nets
- · Overhead fans
- Tea & coffee making facilities
- Hair dryer

#### MEAL TIMES

Meal Times - meal times are at the usually accepted times but can be dependent on game drives and will vary seasonally. A wide range of cuisine is served blending local ingredients with international flavours.Meals will be served outdoors where possible and often around a boma fire in the evening.

#### CHILDREN'S POLICY

Children's policy is 6 - 12 years of age. Children under 6 years can only be accepted through prior arrangement with management.

#### ACCESS

<u>Charter flights available</u>

• Road transfers available from Victoria Falls town, Victoria Falls airport, Livingstone airport and from Kasane in Botswana.







• Guests may self-drive to the Lodge should they wish. The Lodge is approximately 15 kms from the border town of Livingstone in Zambia.

#### RATES INCLUDE

- Transfers to and from Livingstone Airport, Victoria Falls Town and Victoria Falls Airport
- 3 meals a day
- Park Entry fees
- 2 All inclusive activities as outlined above per day
- Soft Drinks, local beers and house wines
- Laundry
- Service Charge

#### RATES EXCLUDE

- Additional activities
- Visas which may be required
- Imported wines and spirits

Sussi Lodge: RATES



## THE VICTORIA FALLS

Described by the Kololo tribe living in the area in the 1800's as 'Mosi-oa-Tunya' - 'the Smoke that Thunders' and in more modern terms as 'the greatest known curtain of falling water', Victoria Falls are a spectacular sight of awe-inspiring beauty and grandeur on the Zambezi River, bordering Zambia and Zimbabwe.

Columns of spray can be seen from miles away as 546



million cubic meters of water per minute plummet over the edge (at the height of the flood season) over a width of nearly two kilometers into a deep gorge over 100 meters below. The wide basalt cliff, over which the falls thunder, transforms the Zambezi from a wide placid river to a ferocious torrent cutting through a series of dramatic gorges.



Facing the Falls is another sheer wall of basalt, rising to the same height and capped by mist-soaked rain forest. A path along the edge of the forest provides the visitor who is prepared to brave the tremendous spray with an unparalleled series of views of the Falls.

One special vantage point is across the Knife edge bridge, where visitors can have the finest view of the Eastern Cataract and the Main Falls as well as the Boiling Pot where the river turns and heads down the Batoka Gorge. Other vantage points include the Falls bridge and the Lookout Tree which commands a panoramic view across the Main Falls.

"The first impression was unmistakable; immense power, the raw energy unleashed when the entire Zambezi leaps wildly into a black two kilometer wide abyss. The scale is massive, the spectacle spellbinding and perpetually changing. The falls hiss and roar as if possessed, they rumble and crash like thunder. Vast clouds spew and billow out from the seething cauldron of its dark impenetrable depths. The moving water

creates a magnetism that sucks you closer, so that you recoil in horror to quench a subliminal sacrificial urge." (Jumbo Williams, *Zambezi, River of Africa.* 1988)

## Sightseeing

The Victoria Falls Bridge was commissioned by Cecil John Rhodes in 1900, although he never visited the falls and died before construction began, he expressed his wish that the "railway should cross the Zambezi just below the Victoria Falls. I should like to have the spray of the falls over the carriages."

The bridge affords a magnificent view both down the



gorge on the one side and through to the falls on the other. The immense depth of the gorge can be fully



appreciated from this perspective and combined with the sea green river below, the shiny black rock face and lush green foliage, the 360 degree view from the bridge is breathtaking.

#### Aerial view of the Falls:

To fully appreciate the incredible size of the Falls, and the awesome power of the water as it carves into the deep zig zagging gorges for eight kilometers, one must see it from the air. Microlight and fixed wing flights are available. The pilot will take you along the wide tranquil upper Zambezi, and over the huge 2 km rent in the earth. The breathtaking sight of this magnificent natural phenomena, seen in all its glory from the

air, is unforgettable. Helicopter Flights are also available from United Air Charters.

## Walks



On the opposite cliff, facing the falls, you can take a well marked and paved walk through the **rain forests**. Every so often the path will open out into a clearing for a view of the falls. Further along this path is the **Knife Edge Bridge** which affords an impressive panorama depending on the time of year. Although less can be seen of the width of the Falls during the wet season, the intense spray provides welcome relief from the heat, but don't carry anything you don't want to get wet!

During the dry season, be sure to take a walk along the lip of the Falls themselves. Sometimes the water is

low enough to walk all the way across to **Livingstone Island**, the place where David Livingstone had his first glimpse of the Falls. This is surely one of the most magnificent views in the area.



Another interesting perspective is deep within the gorge into which the Falls descend. From the parking lot, look for the signs pointing to "The **Boiling Pot**." It's quite a steep climb, but well-worn steps make it a fairly easy descent. Coming up is of course a little more strenuous, but the view from below of the wide Zambezi thundering over the cliff, then compressed into the deep thin crevice turning into the Batoka Gorge, crashing and swirling over rapids, is quite spectacular.

From this vantage point one can also see up to the impressive Victoria Falls Bridge, spanning the gorge

over 100 meters above.



The best place for a wide range of crafts and curios is the **Mukuni Victoria Falls Craft Village**. From intricate animal carvings in stone, wood, or the beautiful green malachite, masks, drums, marimbas, spoons, book ends, walking sticks, jewellery and much more. The vendors can be really pushy however, yelling for your attention from all sides, so be firm. Look at everything before buying as some offer better quality than others. They are usually happy to trade for things like T shirts, batteries, shoes, or anything else hard to come by in Zambia. You'll find it in the parking area just above the Falls

where most of the walks begin and alongside the **Victoria Falls Field Museum**. This little museum attempts to explain how the falls were formed over the millenia. It is built over an actual excavation site that has uncovered evidence of early hominids who lived in the area as far back as 2.5 million years ago.

**Mosi O Tunya National Park** is situated along the upper Zambezi stretching from and including the Falls for about 12kms up river. It is only 66 square kilometers but provides a home for numerous antelope species, zebra, giraffe and the recently acquired white rhinos, one of whom gave birth in the park in 1994. These are the only rhinos to be seen in Zambia as its previously large population has been completely eliminated through poaching. One can take a pleasant drive around the park in a couple of hours and almost all the species there should be seen at close range. Since there are no predators, they are very relaxed and afford some excellent photo opportunities.

**Mukuni Village** is an authentic tribal village where thousands of people live and work. In July of each year the Leya people partake in the colorful Lwiindi Ceremony. The local people believe the spirits of their ancestors still dwell in the gorges of the Falls and during the Lwiindi, they offer sacrifices to them for rain.

## What to do

The Victoria Falls area is rapidly becoming known as the 'Adventure Centre' of Southern Africa, with various adrenaline sports, unmatched scenery of breathtaking proportions, and many other leisure options for outdoor lovers.

Whitewater Rafting through Batoka Gorge Bungi Jumping off the 111m high Victoria Falls Bridge Canoeing on the upper Zambezi Horseback Trails along the Zambezi and surrounding Teak forests River Boarding mega thrills on the Zambezi rapids Abseiling off the sheer cliffs of Victoria Falls Gorge



Tandem Kayaking An experienced kayaker will take you through the raging rapids of the Zambezi Microlighting over the falls

**River Safaris**, Quiet jet-propelled boats take you into remote parts of the upper Zambezi <u>Elephant Back Safaris</u> Tame elephants give the best view for gameviewing in the Reserve. <u>Jet Boating</u> - hi speed jet propelled boats take you down the rapids.



Stop in at the **Adventure Centre** in Livingstone Town for a wide range of adventure / activity services and shops. There are several <u>Adventure Companies</u> offering Riverboarding, White water rafting, Canoeing, Horse riding trails, local tours to the Victoria Falls and around Livingstone. There are Safari operators, a Restaurant, an Internet Cafe, a good Backpackers Lodge and an excellent Arts and Crafts Gallery. You'll find the Centre in the main road from the Falls to Livingstone on the left.

## **Getting there**

The Falls can be approached from the town of Livingstone by traveling south on Mosi O Tunya road for some 11 kilometers. Just before the border, there is a turning to the right which leads to a parking area. Walks all around the Falls are accessible from this point. If approaching from Zimbabwe, cross the border at the town of Victoria Falls and watch for

the left turning just after the Zambian customs post.

Where to stay



There are several hotels and lodges in the Victoria Falls areas providing a wide range of accommodation.

- <u>Taita Falcon Lodge</u> nestles high up on the cliffs of Batoka Gorge and has spectacular views of the Zambezi winding its way through the gorge. Watch the rafters surf the rapids.
- <u>Tongabezi</u> an exclusive and romantic lodge beautifully positioned on the banks of the river, with stunning views across the Zambezi. It is home to just 22 guests in cottages and houses. Personal valets and attention to detail complete an African dream, with emphasis on style, service and atmosphere.
- <u>Ngolide Lodge</u> in Mosi-o-Tunya Rd, Livingstone offers comfortable, affordable accommodation in a convenient location, just 8 kms from the falls.
- <u>Fawlty Towers</u> is right in the middle of Livingstone on the Mosi-o-Tunya Road in the Adventure Centre and has great inexpensive accommodation with a pool.
- <u>Stanley Safari Lodge</u> A very exclusive lodge erected on a hill overlooking the spray of the Victoria Falls and the Zambezi river. The 7 rooms have a fabulous view and stunning sunsets. The 4 suites each have their own private plunge pool.
- <u>Sussi & Chuma</u> An enchanting riverbank hideaway just 10 minutes upstream of the Victoria Falls. Hidden in the riverine forest is a private luxury tree house, built among the branches of a huge ebony. . It is not uncommon to see elephant, buffalo or rhinoceros passing below our walkways.
- Zambezi Royal Chundu Fishing and Safari Lodge is further up river is offering riverfront chalets and 3 tree houses.
- A new <u>Sun International Resort</u> has opened very close to the Falls. There are two hotels, The Zambezi Sun (3 star hotel) as well as The Royal Livingstone (5 star hotel). Each of the hotels has its own design, specific character and identity. The needs of the widest possible range of

clients are provided for, including families and corporate and conference groups, as well as top end individual travellers.

- For something a little different, try <u>Jungle Junction</u>. Spend a few nights on a magical jungle island right in the middle of the Zambezi. They'll take you over to the island in a traditional makoro and give you a secluded and comfortable bed to camp down for the night. Wander around the lush island and find one of the many isolated hammocks to kick back and soak up the therapeutic rhythm of this great river.
- Thorntree has 9 en-suite, self contained rooms all with river views
- The Waterfront has a superb view of the river and offers both chalets, tents and camping
- <u>Chundukwa Tree Lodge</u> Camp has wood and thatch chalets on stilts over the River and offers horse trails and canoeing.
- Others are the River Club a luxury lodge in colonial style on the banks of the Zambezi
- <u>Zig Zag Bed & Breakfast</u> is a family run establishment in central Livingstone offering good budget accommodation, motel style, with an excellent restaurant and the best cappuccinos in town.
- <u>Jolly Boys</u> Backpackers: in the centre of Livingstone offer affordable thatched double and twin chalets, air conditioned ensuite rooms, dormitories and camping. They have a swimming pool, pool table, restaurant, self catering kitchen and bar with DSTV.

## For Campers and Backpackers,

Try <u>Jolly Boys</u> or <u>Fawlty Towers</u> in Livingstone, <u>Maramba River Lodge</u> on the main road from Livingstone to the Falls, <u>Jungle Junction</u> up river on an exquisite island in the Zambezi, or <u>The</u> <u>Waterfront</u>.

All these establishments can arrange for any activities in the Victoria Falls area.

## **Guest Houses**

- Wane Guest Lodge
- <u>Nkhwazi Guest Lodge</u>
- Chanters Lodge

## When to go

Different times of the year will provide completely different experiences of the Falls region. Peak flood season is around March and April and the full power of the falls can be experienced in all its glory. But due to the masses of spray rising from the fallen water the full width of the Falls cannot be seen on foot. The aerial view at this time however is spectacular, with clouds of spray rising high into the sky.

As the floods abate the view of the falls gets better and better through the year, but at it's lowest, around November and December the Falls become little rivulets running over the edge and in some places

along the 1,7km width no water falls at all. This season's gift is the view of the impressive cliffs that form the Falls wall and the magnitude of the abyss can be fully appreciated. Sobek and Safari Par Excellence do trips by raft to the base of the Falls in low season called 'the float of angels".

## **Getting around**

AJ Car Hire and Tours offers chauffeur driven cars or self drive hire and takes tours around the area as well as airport transfers. Makoro Quest also does day trips and transfers

## **Tours from Livingstone**

Try Wildside Tours & Safaris for a variety of trips in the region.

## **Creation of the Falls**



It is thought that earth movement in an earlier geological period diverted the south-easterly flowing upper Zambezi to a general easterly direction and so initiated the development of a waterfall in an area occupied by a massive bed of basalt which is about 305 m thick.


The basalt, through which the Zambezi runs for 209 kms in the Livingstone area is characterised by very marked joints or cracks, which may have developed as the molten lava cooled. One dominant series of joints running in an east-west direction is associated with zones of soft material within the basalt.

Since the Zambezi is flowing due south in the Livingstone area, these softer materials are very easily eroded to form the great east-west gorges. Upstream retreat of the Falls is due to a second

major series of joints running north-south. Gradual erosion of small joints that run north-south caused the river to be concentrated into a narrow fissure and the broad fall line was abandoned. Once this happened, it was only a question of time before the narrow gorges cut back into another transverse fracture zone of soft material. This gouging out of the soft zone again established a broad fall. This process has been repeated over many years and the zigzag gorges represent seven previous lines of Falls.

The Devil's Cataract, on the Zimbabwe side, which is 21-37 m lower than the rest of the present falls, shows how the force of water is starting to cut back along such a line of weakness. It will probably erode its way back to another east-west joint where a future line of the falls will eventually become established.

## Livingstone's first sighting



In 1851, Livingstone first heard of the great waterfall, but it was only in 1855 that he set out to visit it. He spent the night on Kalai Island a few kilometers upstream of the Falls, having come down river by foot, and the next morning set off in a small canoe to approach the thundering smoke. He landed on the biggest island on the lip of the falls, now called Livingstone Island and from there obtained his first view of the falls.

" Creeping with awe to the verge, I peered down into a large rent which had been made from bank to bank of the broad Zambezi, and saw that a stream of a thousand yards broad leaped down a hundred feet and then became suddenly compressed into a space of fifteen to twenty yards....the most wonderful sight I had witnessed in Africa."

Of the surrounding area he wrote: "No one can imagine the beauty of the view from anything witnessed in England. It had never been seen before by European eyes, but scenes so lovely must have been gazed upon by angels in their flight" (Livingstone 1857)

## **Other Memorable quotes**



"At whatever part one looks, the rays of the sun shining on the descending masses of foam, form a double zone of prismatic colors, of whose depth and brilliancy no one who has only seen the faint tints of an ordinary rainbow can form any conception. Such are the Victoria Falls - One of, if not the most transcendentally beautiful natural phenomenon on this side of Paradise" (F.C. Selous, 1881)

" A truly magnificent sight, and one which brings home the tremendous glory of the whole mighty work of Nature, and the comparative insignificance of Humanity" (P.M. Clarke, 1925)

- <u>PACKAGE TOURS</u> offers a list of tour operators that will arrange all your travel requirements to Victoria Falls and other Zambian destinations.
- More on Livingstone Town just 10kms from Victoria falls
- ZAMBEZI ADVENTURE ACTIVITIES
- For more detailed information on Livingstone and Victoria Falls see the website of the Livingstone Tourism Association <u>www.livingstonetourism.com</u>